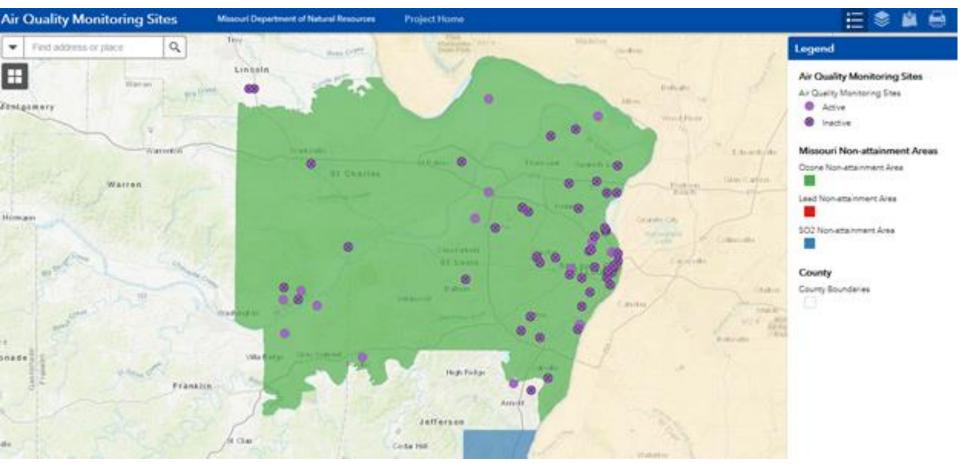
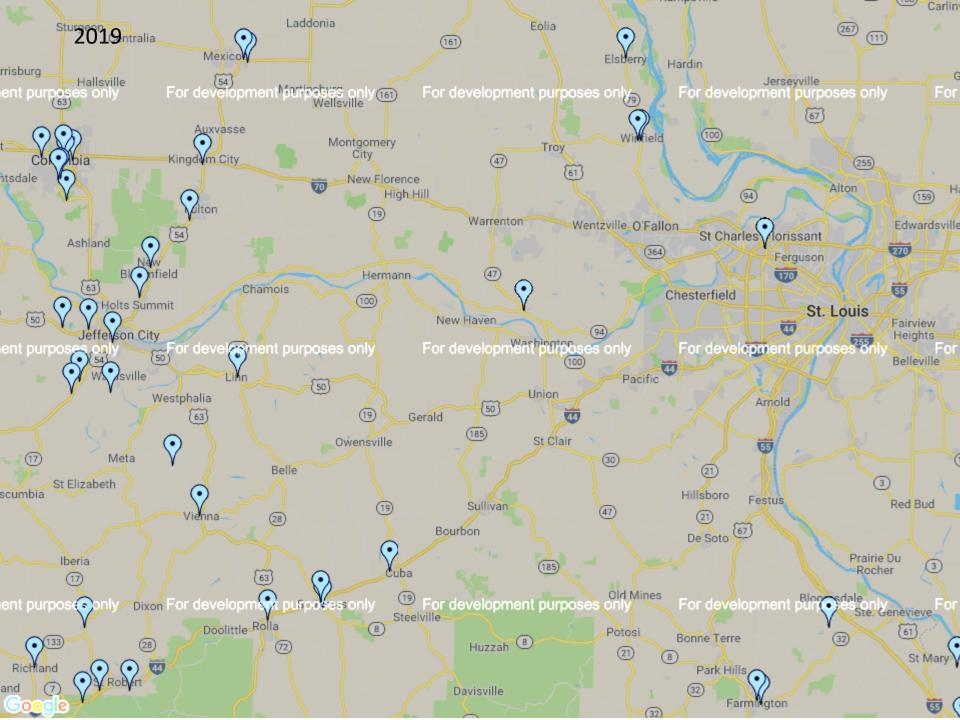
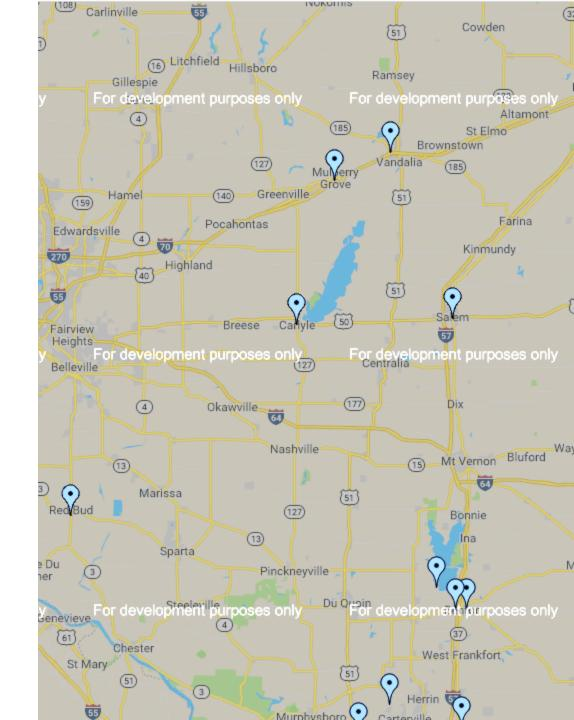
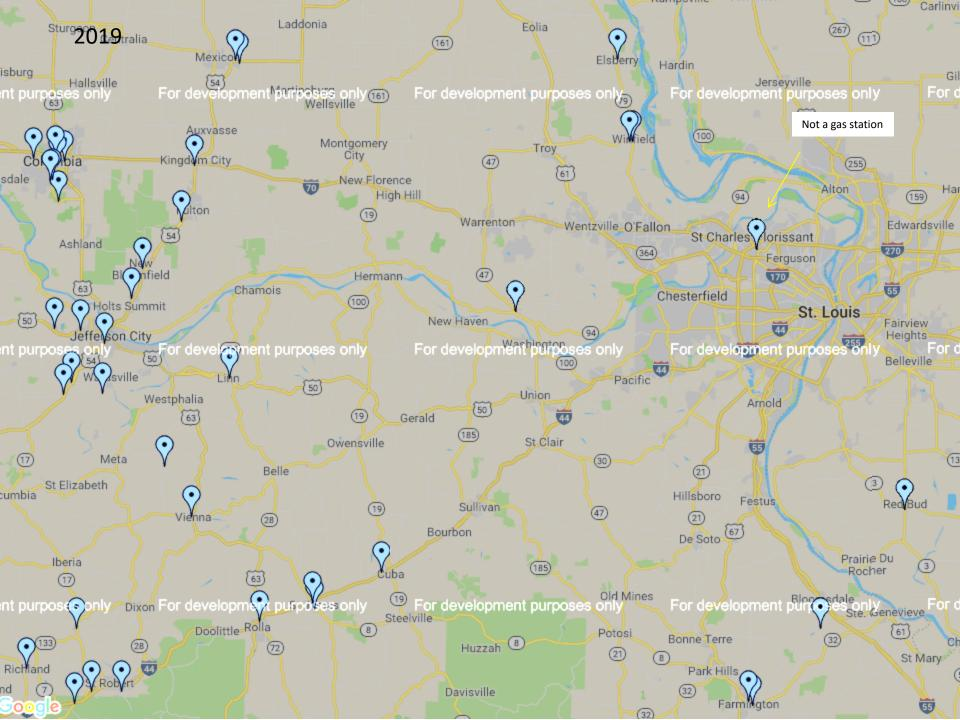
## 2019

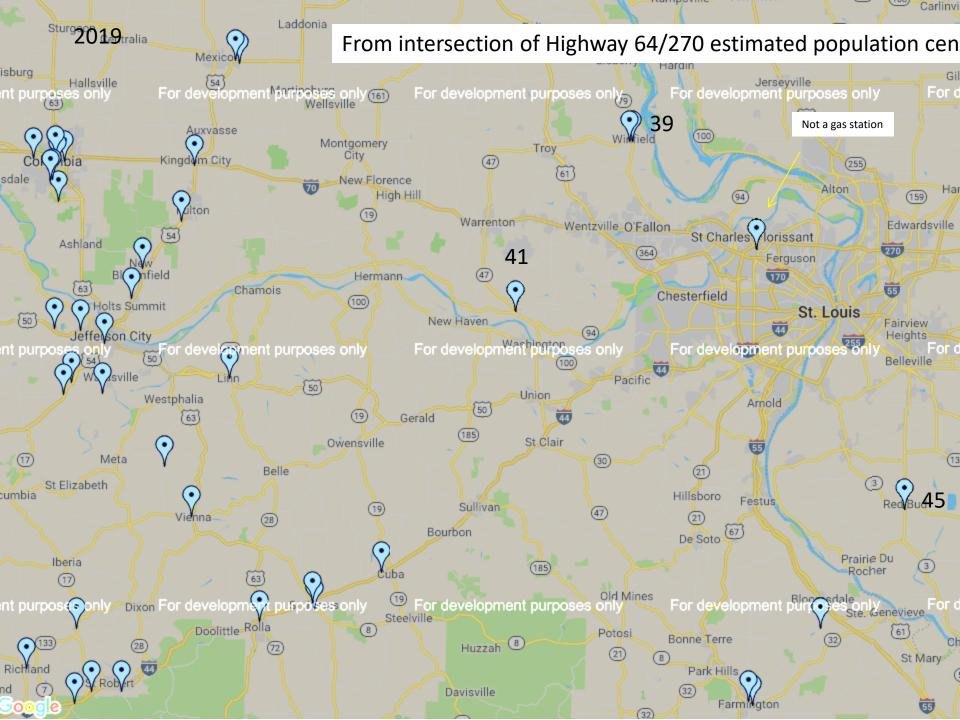


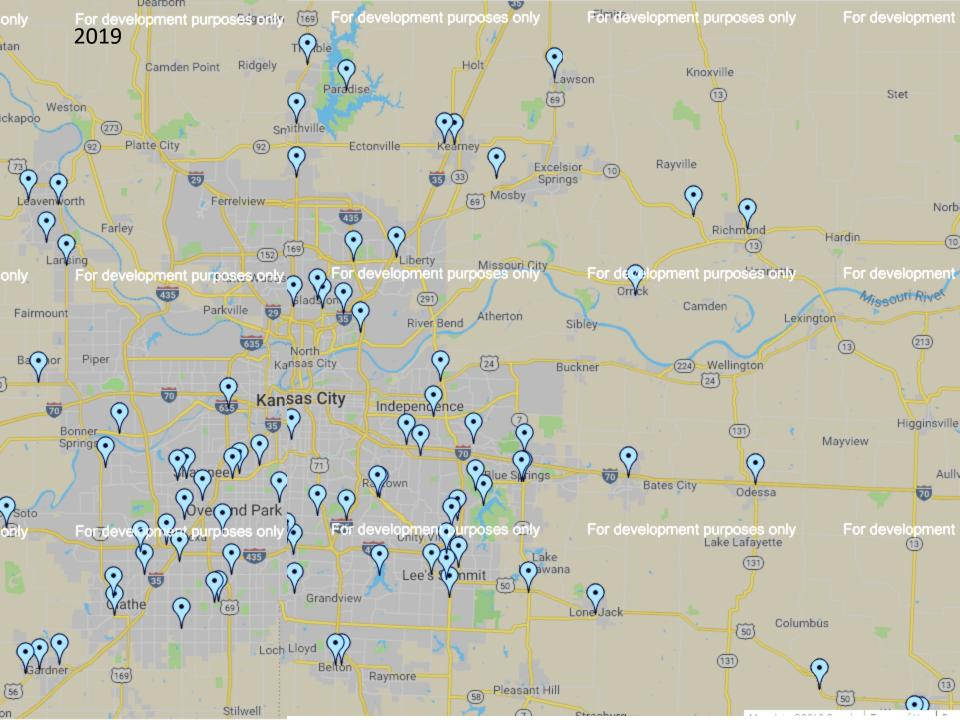
~ 60 monitoring site with only 15 active and

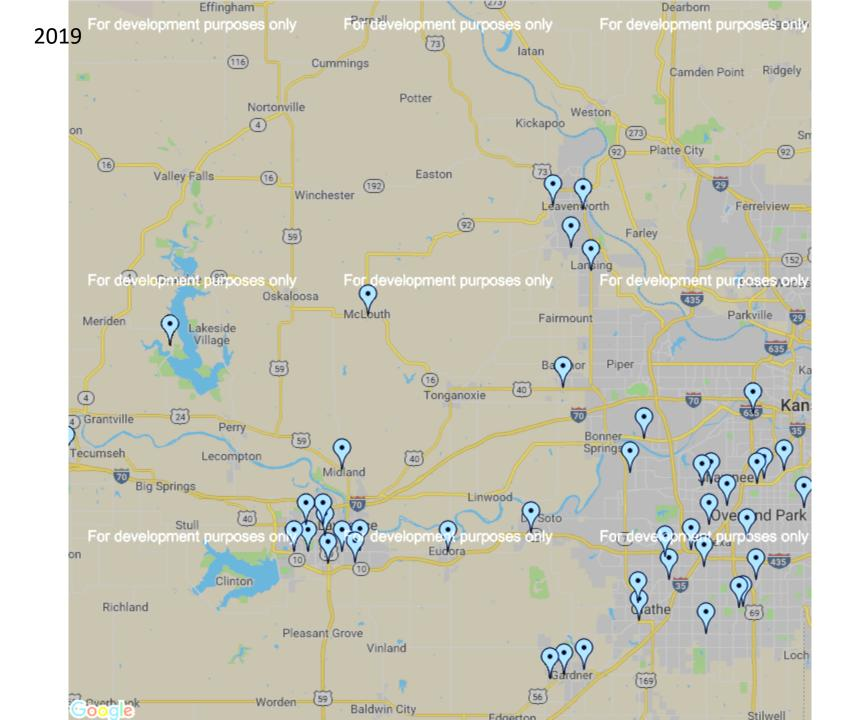






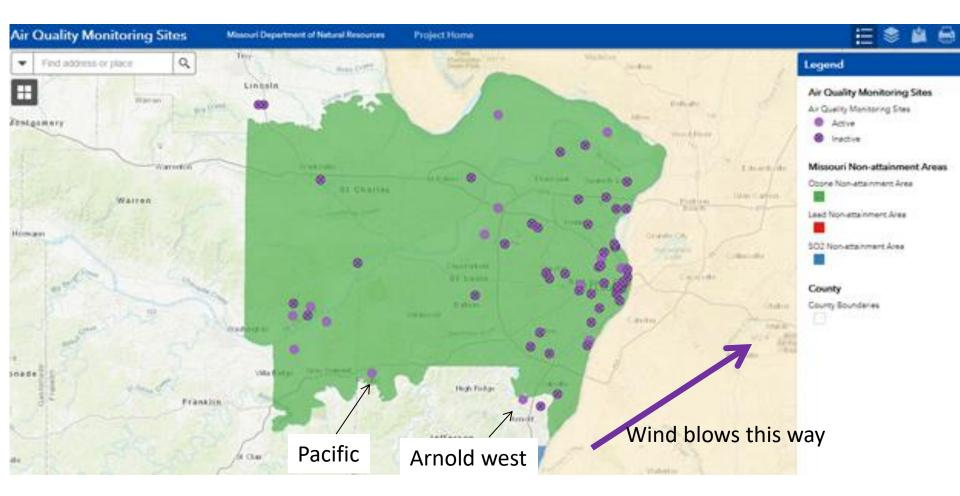






<i>St. Louis</i> 2019	2014	2015	2016	2017	2018 <sup>cd</sup>		CV - 70	2018 <sup>c</sup>	14-16	15-17	16-18 <sup>c</sup>
Arnold West Jefferson	72	69	70	66	71	] [	77	4	70	68	69
Blair Street* St. Louis City	66	63	68	68	77	[	77	10	65	66	71
Foley West^ Lincoln	67	65	65	66	68	] [	82	3	65	65	66
Maryland Heights St. Louis	72	69	73	67	70	] [	73	3	71	69	70
Orchard Farm St. Charles	72	66	76	68	72	] [	69	6	71	70	72
Pacific St. Louis	65	65	67	62	71	[	84	5	65	64	66
West Alton St. Charles	72	70	75	72	75	] [	66	5	72	72	74

Ch. C......



## Kansas City

Liberty	Clay
RG South	Cass
Rocky Creek	Clay
Trimble	Clinton
Watkins Mill	Clay

65	62	66	69	74
65	65	61	63	66
66	68	69	70	72
64	68	69	66	69
67	64	66	69	72
	65 66 64	65 65   66 68   64 68	65 65 61   66 68 69   64 68 69	65 65 61 63   66 68 69 70   64 68 69 66

78	
89	
74	
78	
78	

64	65	69
63	63	63
67	69	70
67	67	68
65	66	69

## Air Quality Monitoring Sites

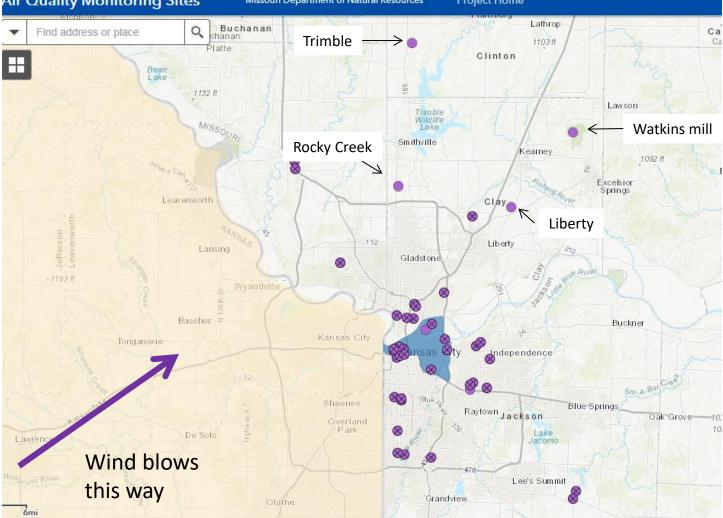
44 39.496 Degrees

Missouri Department of Natural Resources

Project Home

0 4 2

5



2019

## Outstate

Alba	Jasper
Branson†	Taney
El Dorado Springs	Cedar
Finger Lakes	Boone
Mark Twain*	Monroe
New Bloomfield	Callaway
Savannah	Andrew

65	61	59	60	66
58	59	56	58	†
65	60	60	60	64
64	63	65	61	63
60	58	59	60	63
64	65	64	58	64
64	64	62	62	67

94	
N/A	
93	
87	
94	
91	
89	

61	60	61
57	57	†
61	60	61
64	63	63
59	59	60
64	62	62
63	62	63

